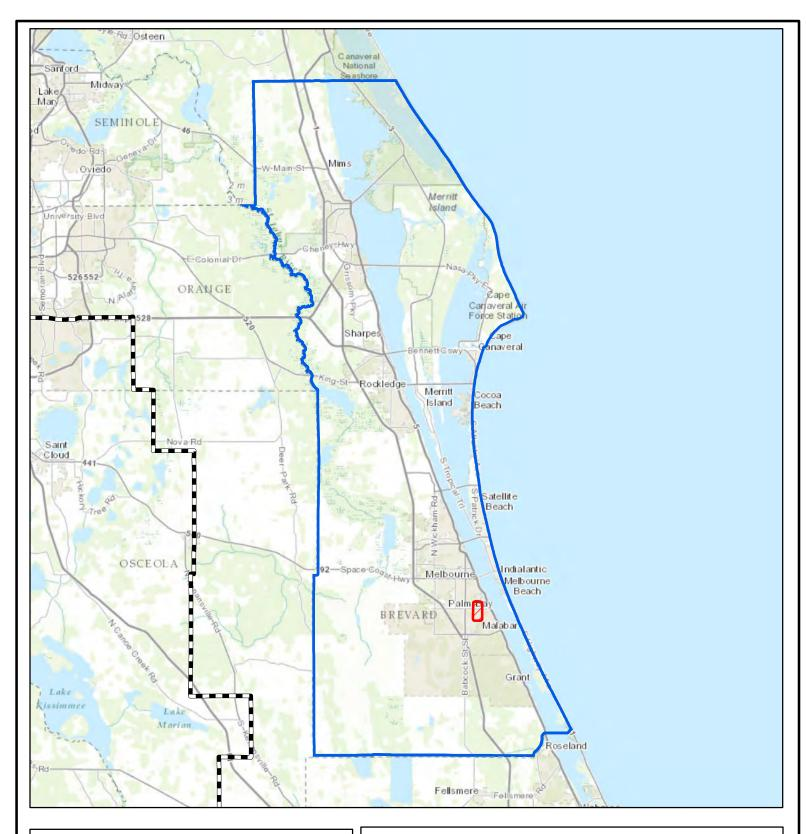


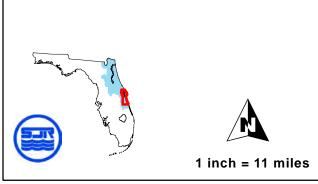
ALACHUA COUNTY



SJRWMD boundary

This map depicts the groundwater contamination area delineated by the Department in Rule 62-524.430, F.A.C., for Alachua County, effective 11/94.



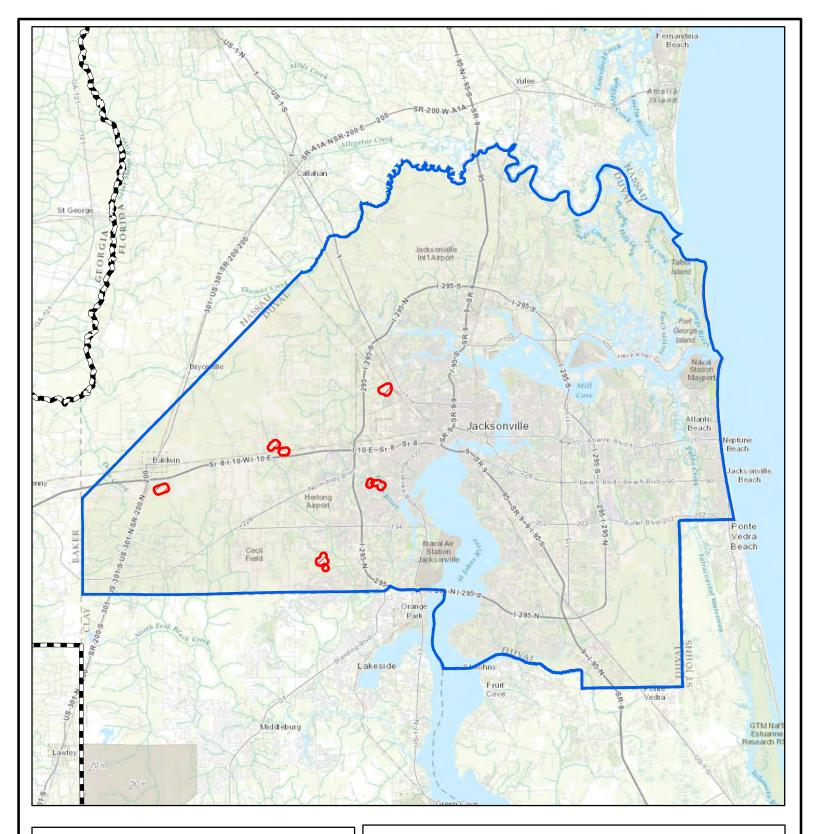


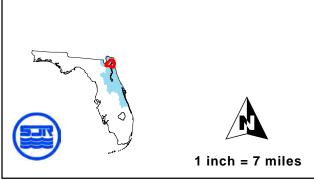
BREVARD COUNTY



SJRWMD boundary

This map depicts the groundwater contamination area delineated by the Department in Rule 62-524.430, F.A.C., for Brevard County, effective 11/94.



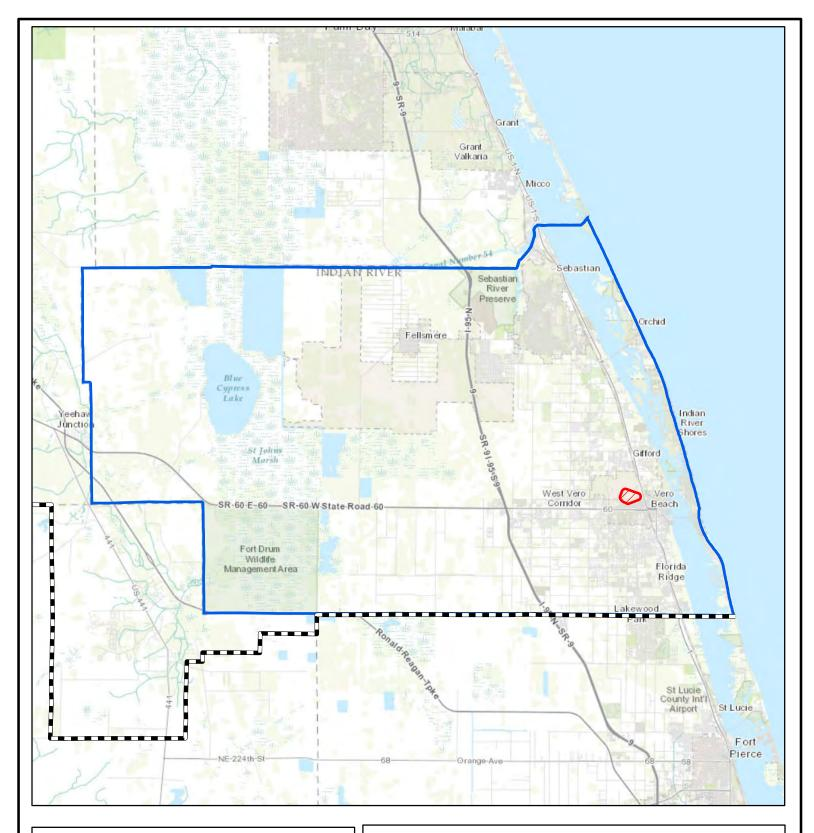


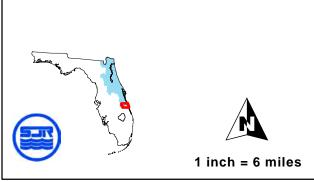
DUVAL COUNTY



■■■ SJRWMD boundary

This map depicts the groundwater contamination area delineated by the Department in Rule 62-524.430, F.A.C., for Duval County, effective 11/94.



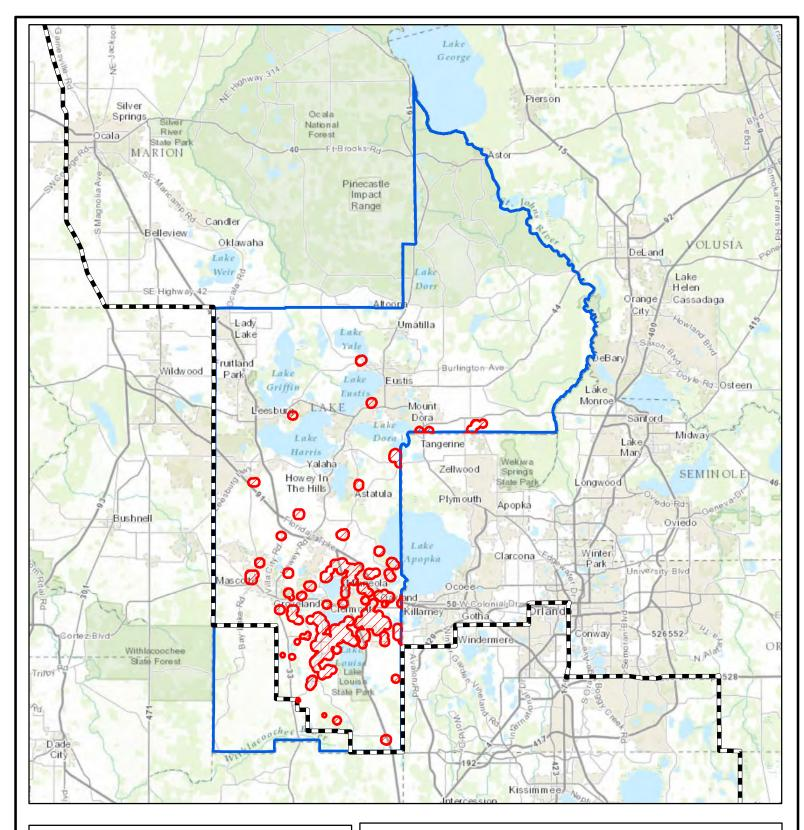


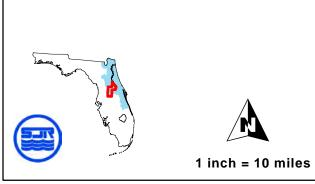
INDIAN RIVER COUNTY



SJRWMD boundary

This map depicts the groundwater contamination area delineated by the Department in Rule 62-524.430, F.A.C., for Indian River County, effective 11/94.



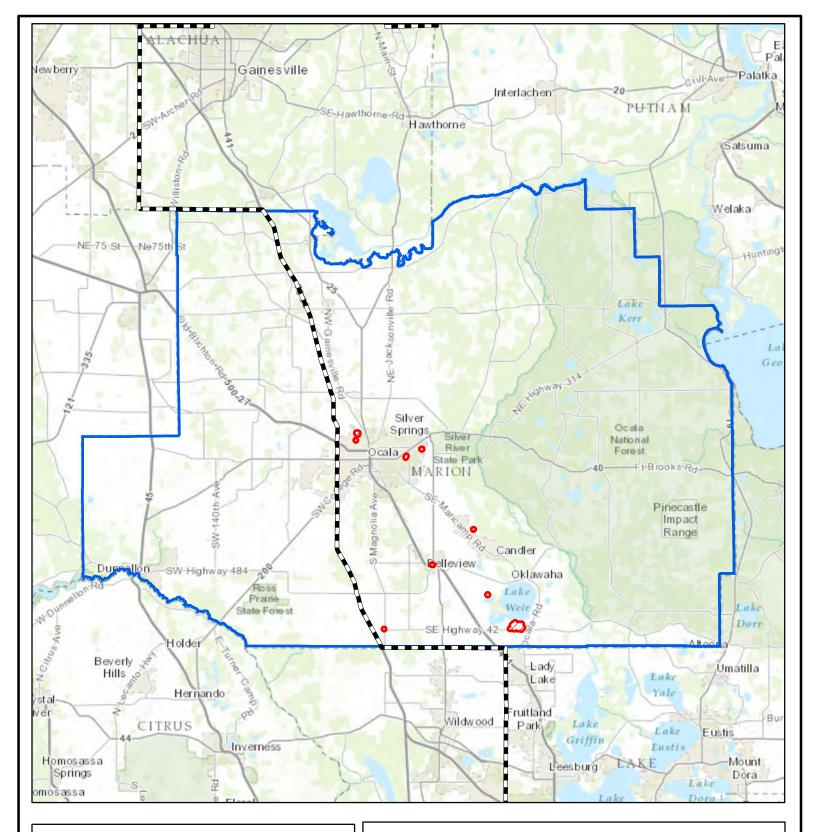


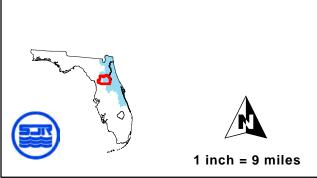
LAKE COUNTY

Delineated area

■■■ SJRWMD boundary

This map depicts the groundwater contamination area delineated by the Department in Rule 62-524.430, F.A.C., for Lake County, effective 11/94.



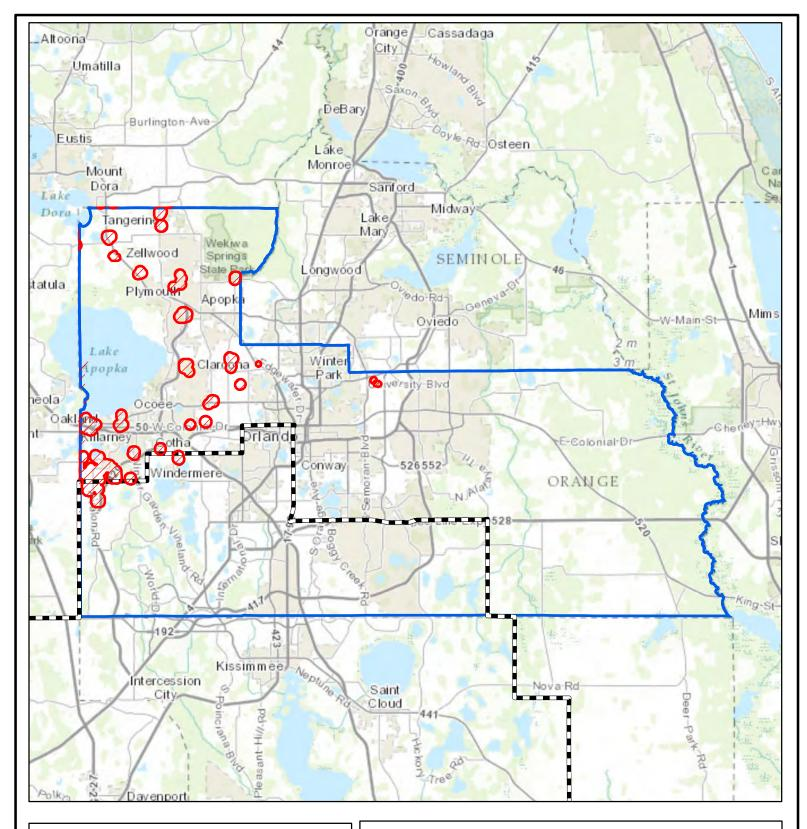


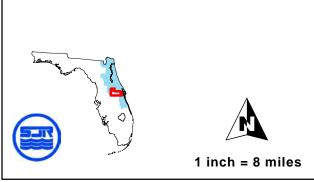
MARION COUNTY



■■■ SJRWMD boundary

This map depicts the groundwater contamination area delineated by the Department in Rule 62-524.430, F.A.C., for Marion County, effective 11/94.



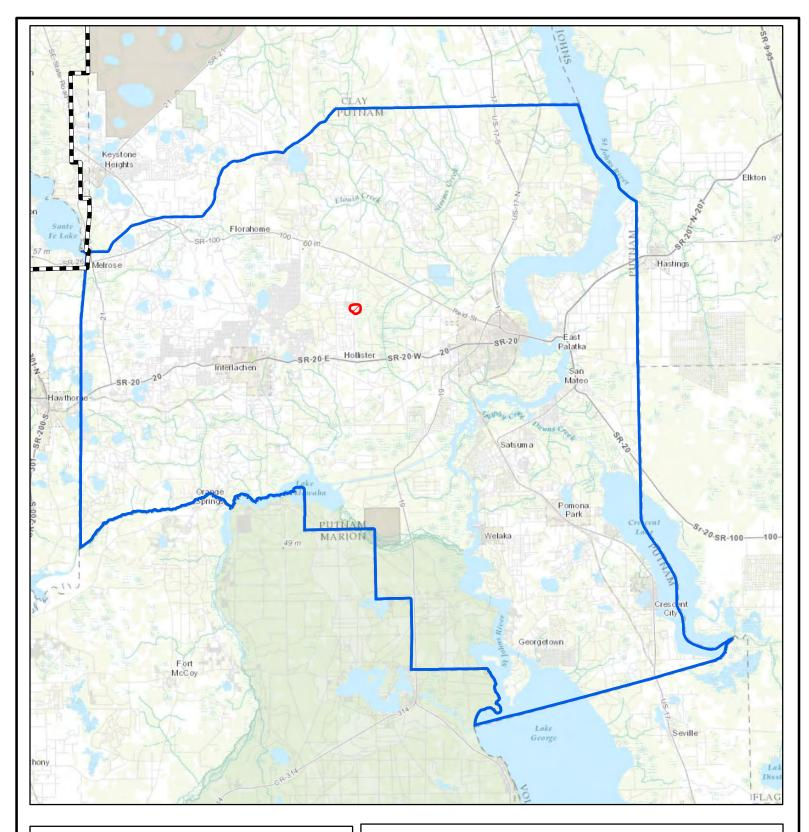


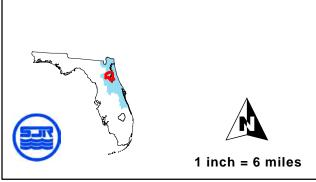
ORANGE COUNTY



SJRWMD boundary

This map depicts the groundwater contamination area delineated by the Department in Rule 62-524.430, F.A.C., for Orange County, effective 11/94.



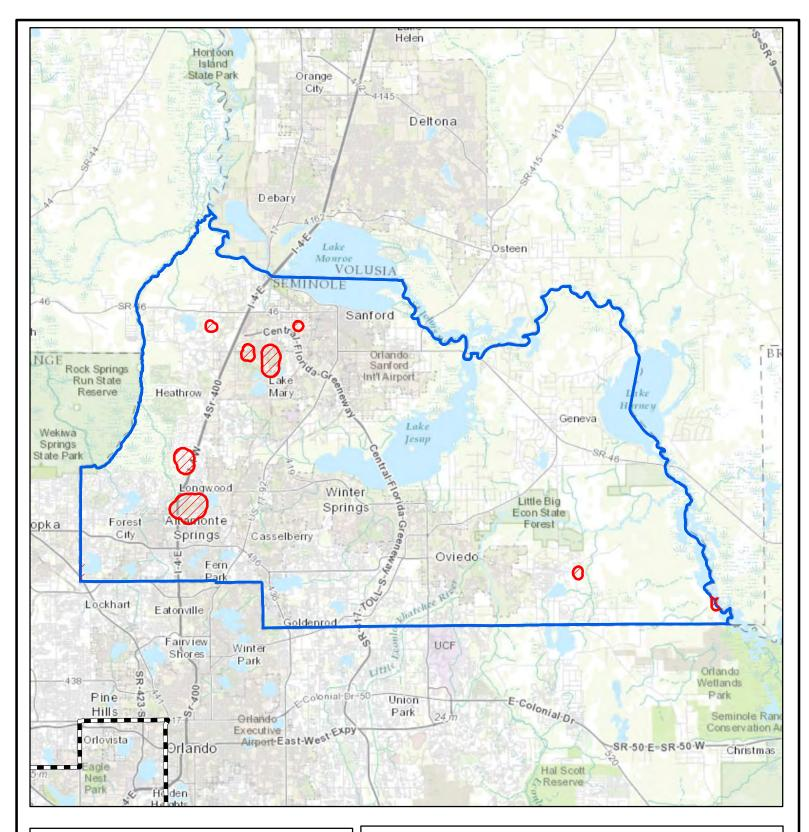


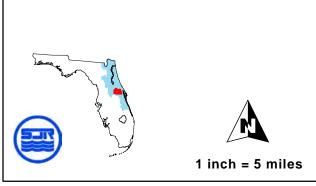
PUTNAM COUNTY



■■■ SJRWMD boundary

This map depicts the groundwater contamination area delineated by the Department in Rule 62-524.430, F.A.C., for Putnam County, effective 11/94.



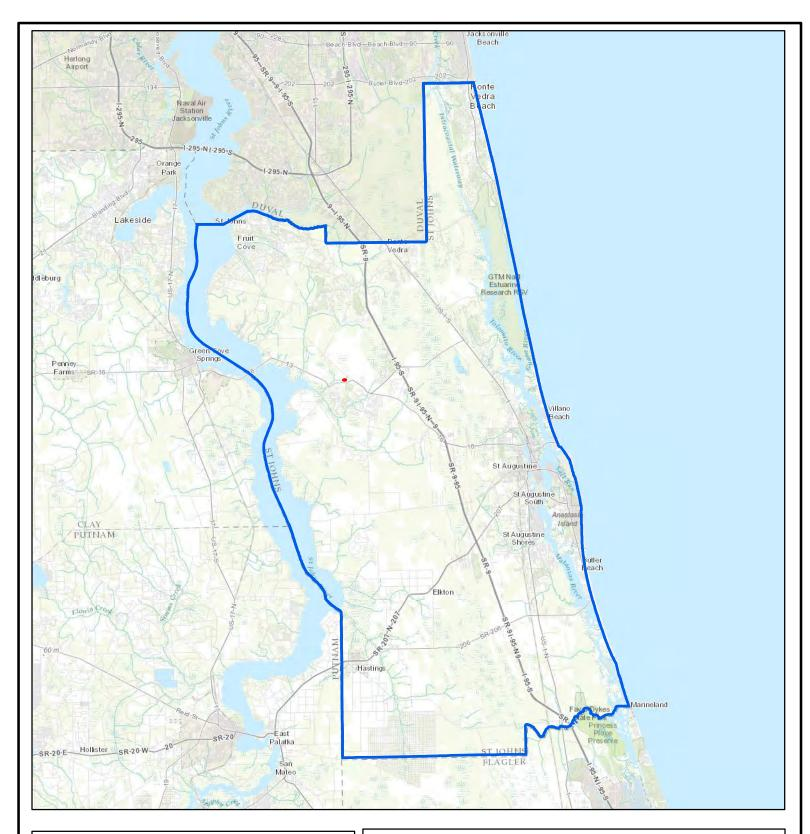


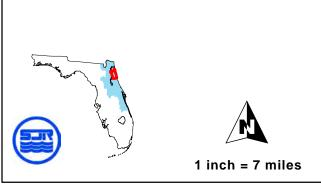
SEMINOLE COUNTY



SJRWMD boundary

This map depicts the groundwater contamination area delineated by the Department in Rule 62-524.430, F.A.C., for Seminole County, effective 11/94.





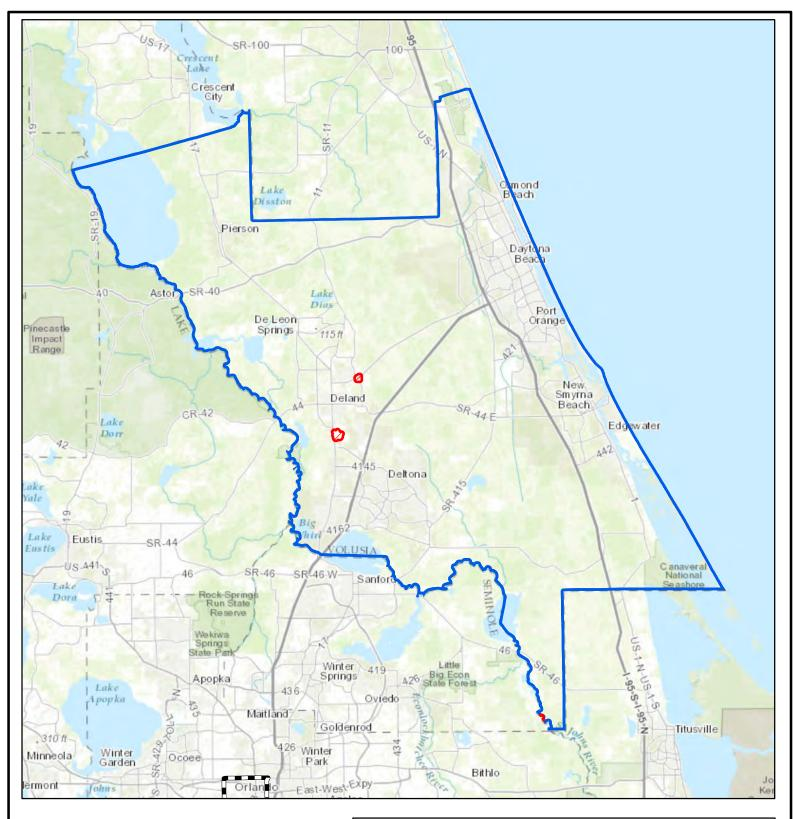
ST JOHNS COUNTY

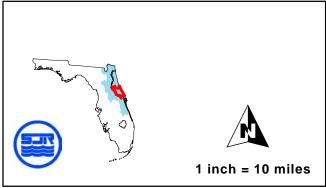


Delineated area

■■■ SJRWMD boundary

This map depicts the groundwater contamination area delineated by the Department in Rule 62-524.430, F.A.C., for St. Johns County, effective 5/00.





VOLUSIA COUNTY



Delineated area

■■■ SJRWMD boundary

This map depicts the groundwater contamination area delineated by the Department in Rule 62-524.430, F.A.C., for Volusia County, effective 11/94.